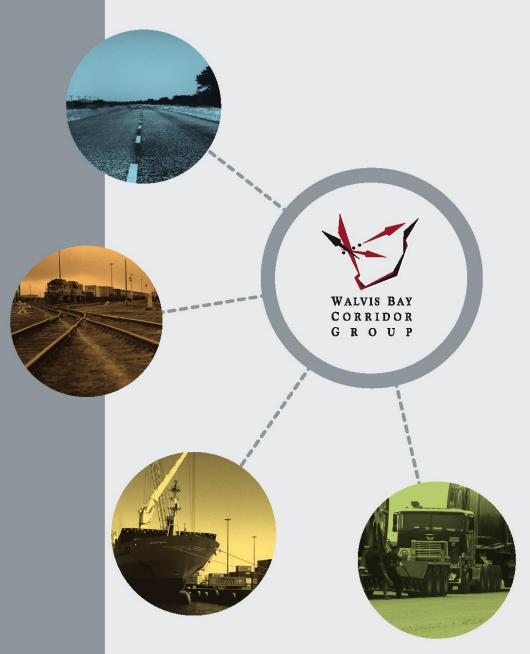
Walvis Bay Harbour
Development,
Transport Corridors
and Logistics Hub

TraLac Annual Conference

**SWAKOPMUND 8 April 2016** 



### **Outline**



WALVIS BAY
CORRIDOR
GROUP

- Members of WBCG,
- WBCG Mandate,
- WBCG Vision,
- Promotion and Infrastructure Dev,
- Connectivity to WB
- WBCG Transport Corridors
- Footprints
- Outcomes

## Members





















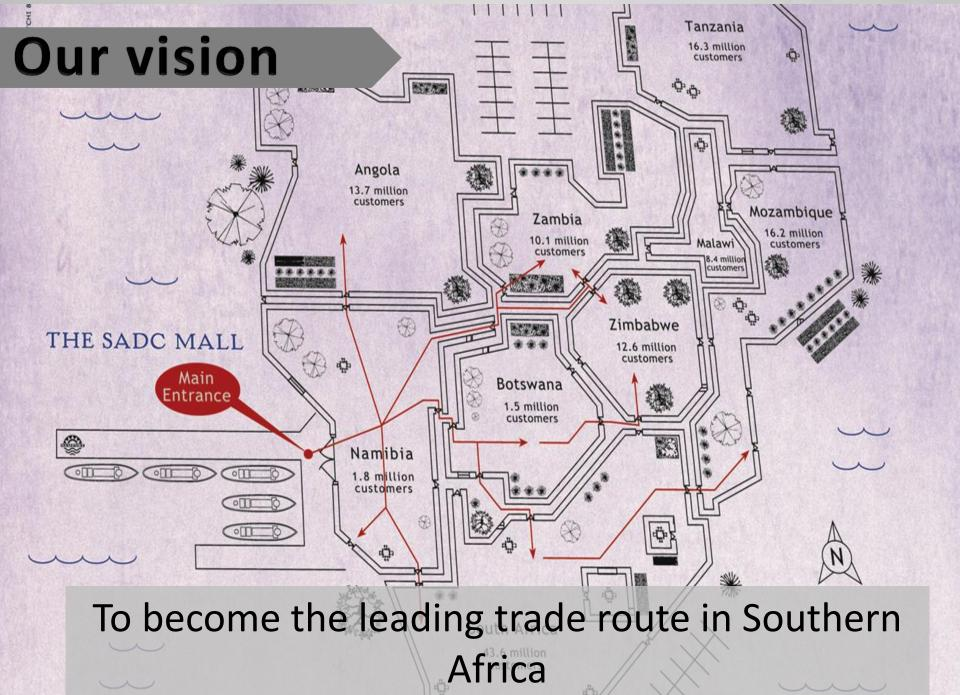














To increase cargo volumes for the Port of Walvis and the Walvis Bay Corridors.



The New Port of Walvis Bay Container
Terminal







STATUS AS AT APRIL 2015



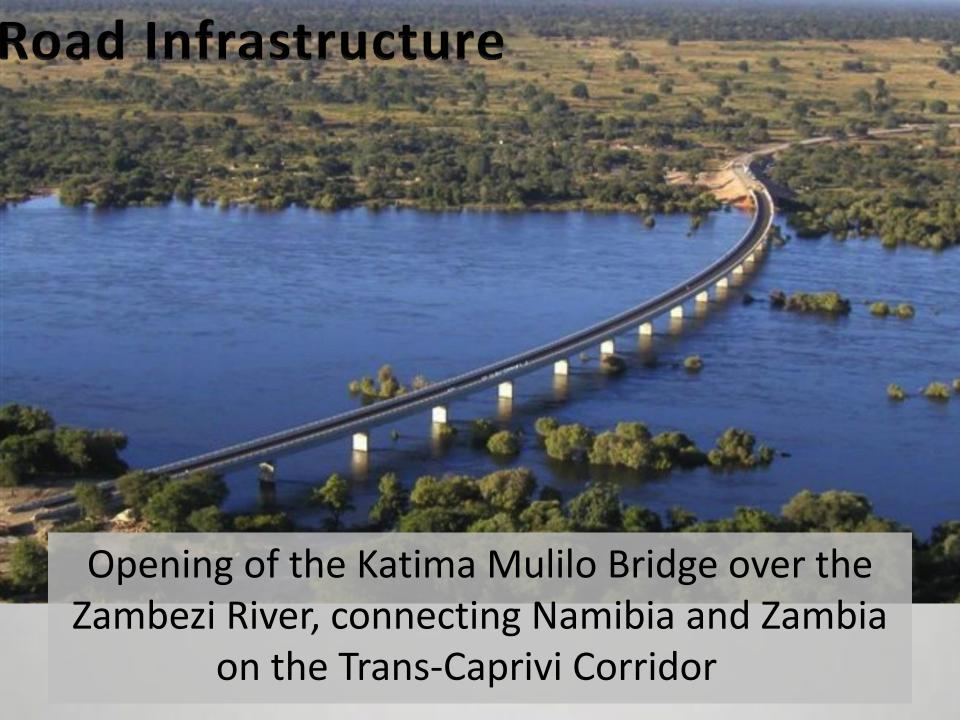
- 1330 HA of port land
- 10,000 m of quay walls & jetties
- 30 large berths



# Our Purpose



Promotion and the utilization of rail infrastructure development



# **Connectivity to Walvis Bay** CONNECTING SADC TO THE WORLD

- Strategic location
- Gateway to West coast of Africa

- International Shipping connections
- Main economic centres in the world

Our Corridors \*\*\* \*\*

TRANS KALAHARI

Botswana, SA, Zimbabwe

• WALVIS BAY-NDOLA-

**LUBUMBASHI (AKA TRANS** 

**CAPRIVI)** 

Zambia, Zimbabwe, Malawi, DRC

• TRANS CUNENE

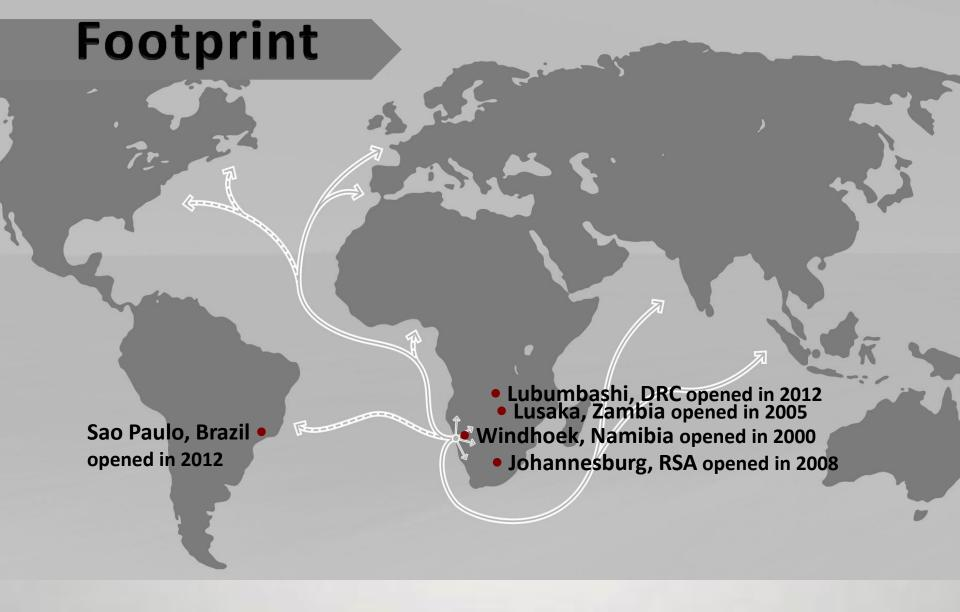
Angola

TRANS ORANJE

**Northern Cape Province** 



**Tanzania** 



WBCG Business Development Offices

#### **Outcomes**

- Creating alternative trade routes
- Reduction in supply chain cost
- Reduce transit time
- Continuous improvement
- Increase in Intra & Inter Regional trade

# THANK YOU FOR YOUR KIND ATTENTION

IMMANUEL SHIPANGA
Projects and Funding

e-mail: projects@wbcg.com.na

